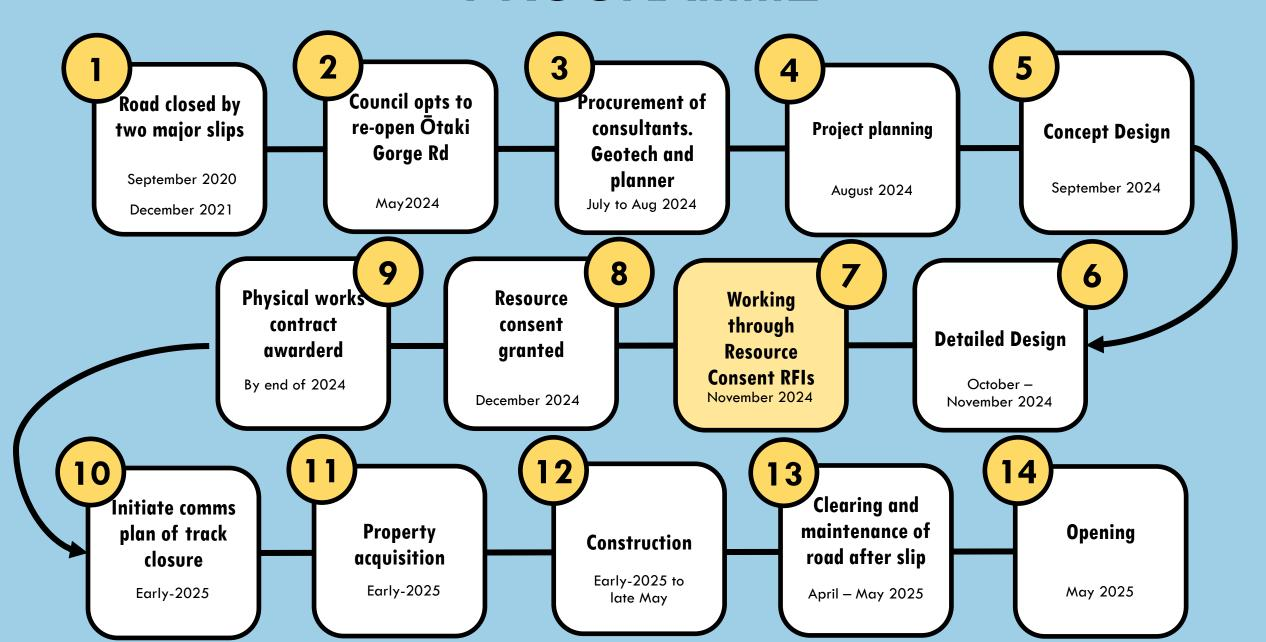
### **Blue Bluff Slip Update**

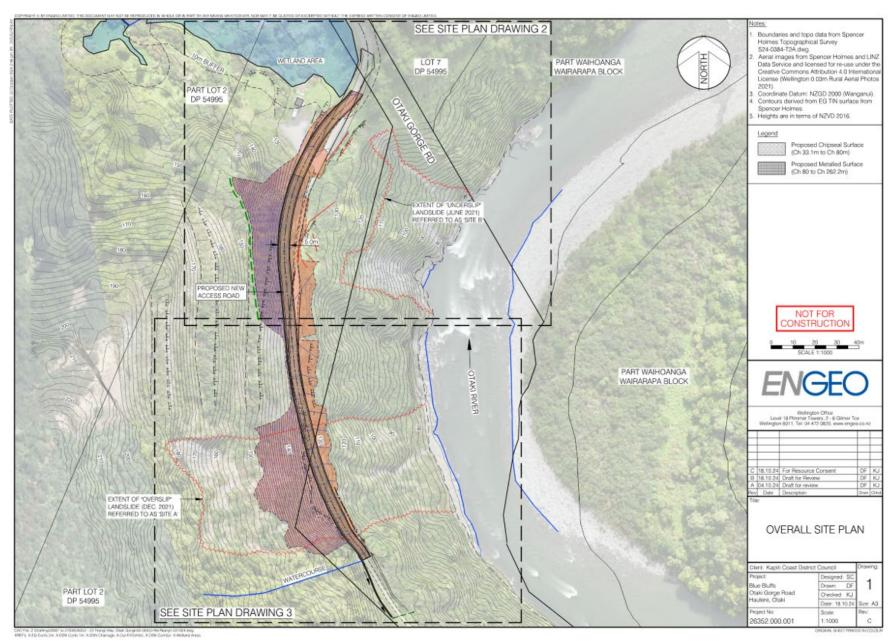
Council Briefing
Tuesday 26 November 2024



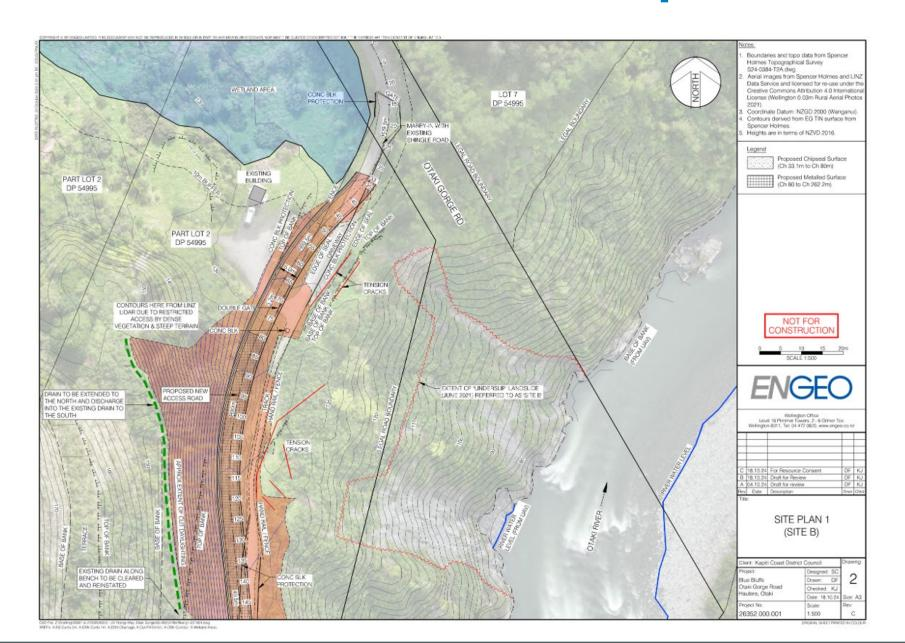
#### **PROGRAMME**



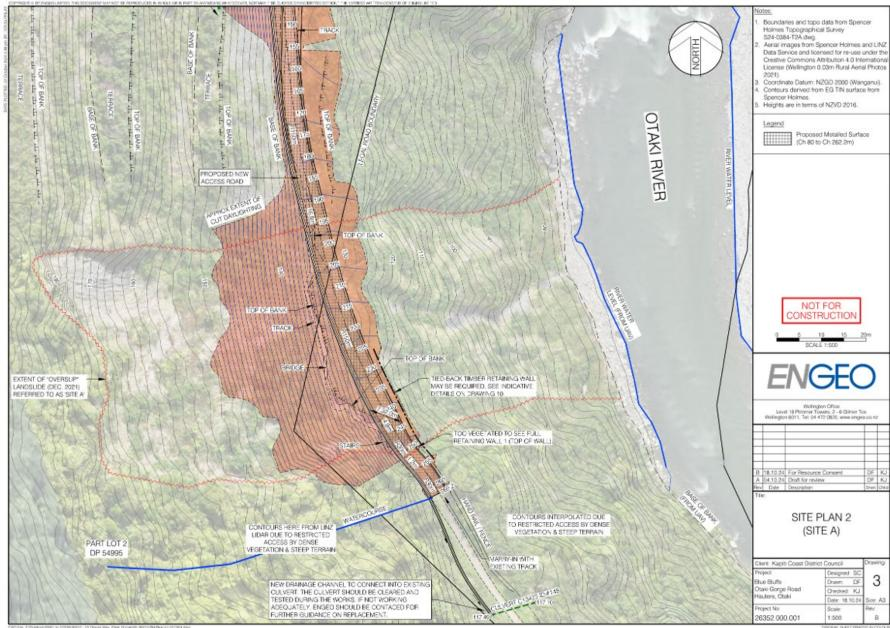
# Latest Plans - New Road Layout



## Site B - Under slip



### Site A - Over slip



#### **Alternative track**



**Distance:** 5 km one way

Time: 2 to 3 hours one way

Dogs: No dogs allowed



## **Property acquisition**



Part 1400 Otaki Gorge Road 12.9465 hectares more or less



#### **Future alternative route**

 Drone survey completed to inform potential swing bridge landing sites

 Looking to meet with Iwi, Doc and stakeholder groups about a long-term solution

 After this, we'll have concept designs engineered and cost estimated.

### **Next steps**

- Ōtaki Community Board update 26th of Novemebr
- Council report for approval of property acquisition 12th of December
- Resource Consent granted
  - Complete property acquisition
  - Inform the community on the upcoming track closure and works in the summer season. Comms and engagement with the affected parties, stakeholders, etc
  - Construction mobilisation and works
- Road to Forks remediation
- Open Road May 2025



# **QUESTIONS**

